

## **GREAT CHART WITH SINGLETON** SCARECROW TRAIL


**Welcome to the Great Chart with Singleton Parish Council Scarecrow Trail.** 

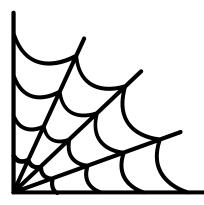
The map to match this list of addresses can be found over the page. Please be aware that the numbers are in no particular order and the locations are approximate. Any scarecrows displaying a U after their number are part of the Under 12 Category.

Please be safe when moving between the scarecrows, you take part in this activity at your own risk. Please also follow the current COVID-19 guidelines.

Please respect the scarecrows and their owners and do not enter private property to see them.


Scarecrows being displayed at Singleton Environment Centre can be viewed between 9am and 4pm each day. Most importantly, don't forget to vote for your favourite in the #Reduce#Reuse#Recycle, Most Unusual/Creative and Under 12 categories, plus your overall favourite, using the QR code below before 12 noon on Monday 1st November. Have Fun, Be Kind, Stay Safe. Happy Halloween!





**SCAN FOR VOTING FORM** 

**1 - 2 Tunbridge Way** 2U - 14 Tunbridge Way **3 - Stevens & Co in the shopping centre 4 - Singleton Environment Centre 5 - 5 Pearmain Way** 6 - 64 Imperial Way 7 - 3 Swaffer Way 8U - 44 Tithe Barn Lane 9 - Cumbrae, The Street, Great Chart **10 - 36 The Bulrushes 11 - 14 Deyley Way 12 - Singleton Village Hall (from the footpath) 13 - 8 Grey Willow Gardens** 14 - 10 Blue Field **15U - Singleton Environment Centre** 17 - 5 Ribston Way **18 - Singleton Environment Centre 19 - Sue Ryder Shop in the shopping centre 20U - 21 Swaffer Way 21 - Singleton Environment Centre** 22 - 34 Reedmace Close



## **PLEASE SEE MAP OVER THE PAGE**

